
Beta & Brews 2019-04-10

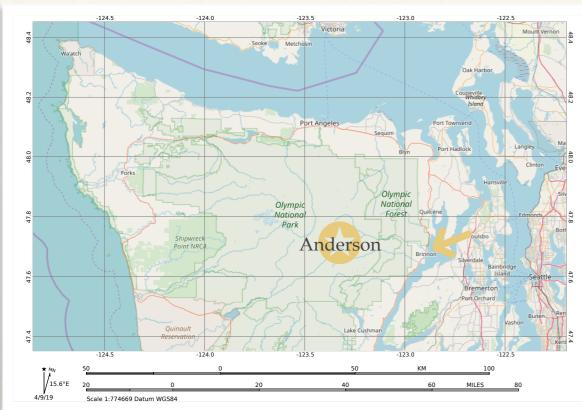
### Mount Anderson

Olympic National Park

#### General Details

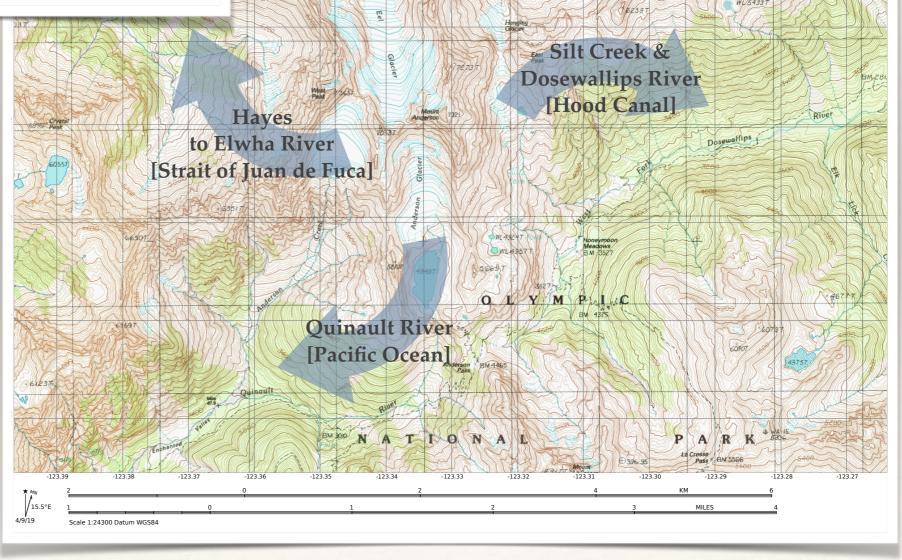
- 7321 ft (2231 m)
- First ascent August 5th 1920 by Fairman B Lee and a party of 13 Mountaineers
- Ranks #10 in Olympic Peaks with 400 ft of clean prominence.
- Ranks #2 on the "Mountaineers Olympia Peaks" List
- Smoot Peak #53



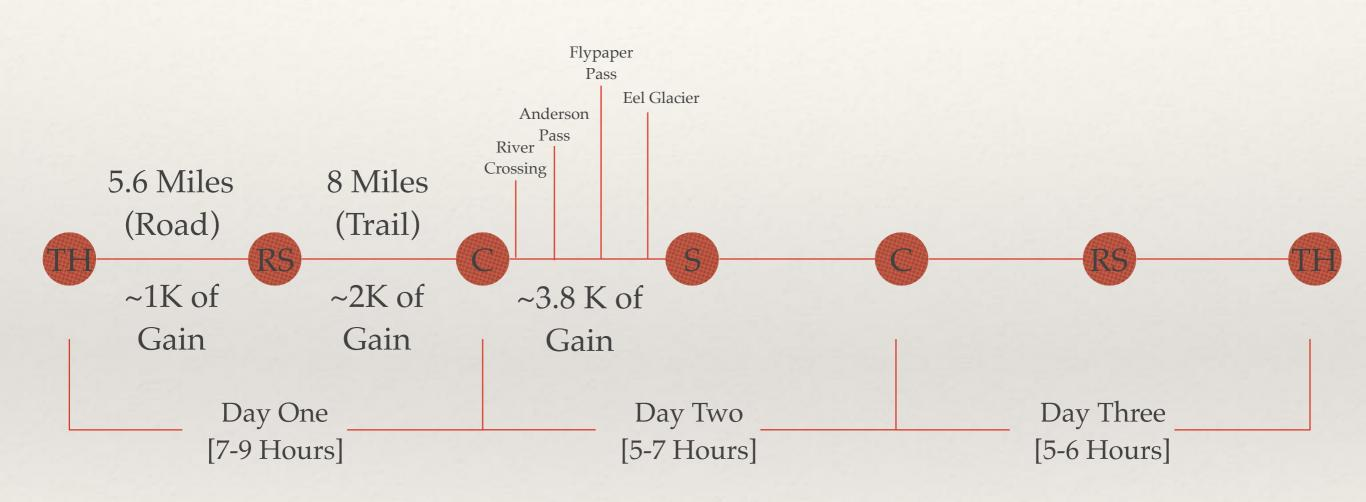


## Position & Significance

"(Anderson's) West
Peak is the hydrological
apex of the Olympic
Peninsula, with it's
waters flowing into the
Hood Canal, the Strait
of Juan de Fuca, and the
Pacific Ocean."
-Olympic Mountains A
Climbing Guide



## Typical Itinerary





Dosewallips River Road

#### To roll or walk...

- Road Wash Out 9 Miles
   From HWY 101
- Adds Approx. 11 Miles Round Trip








Dosewallips & West Fork Trails

## Quintessential Rainforest Hiking

- Second & Old Growth Canopy
- Rhododendrons
- Scenic River & Confluences




















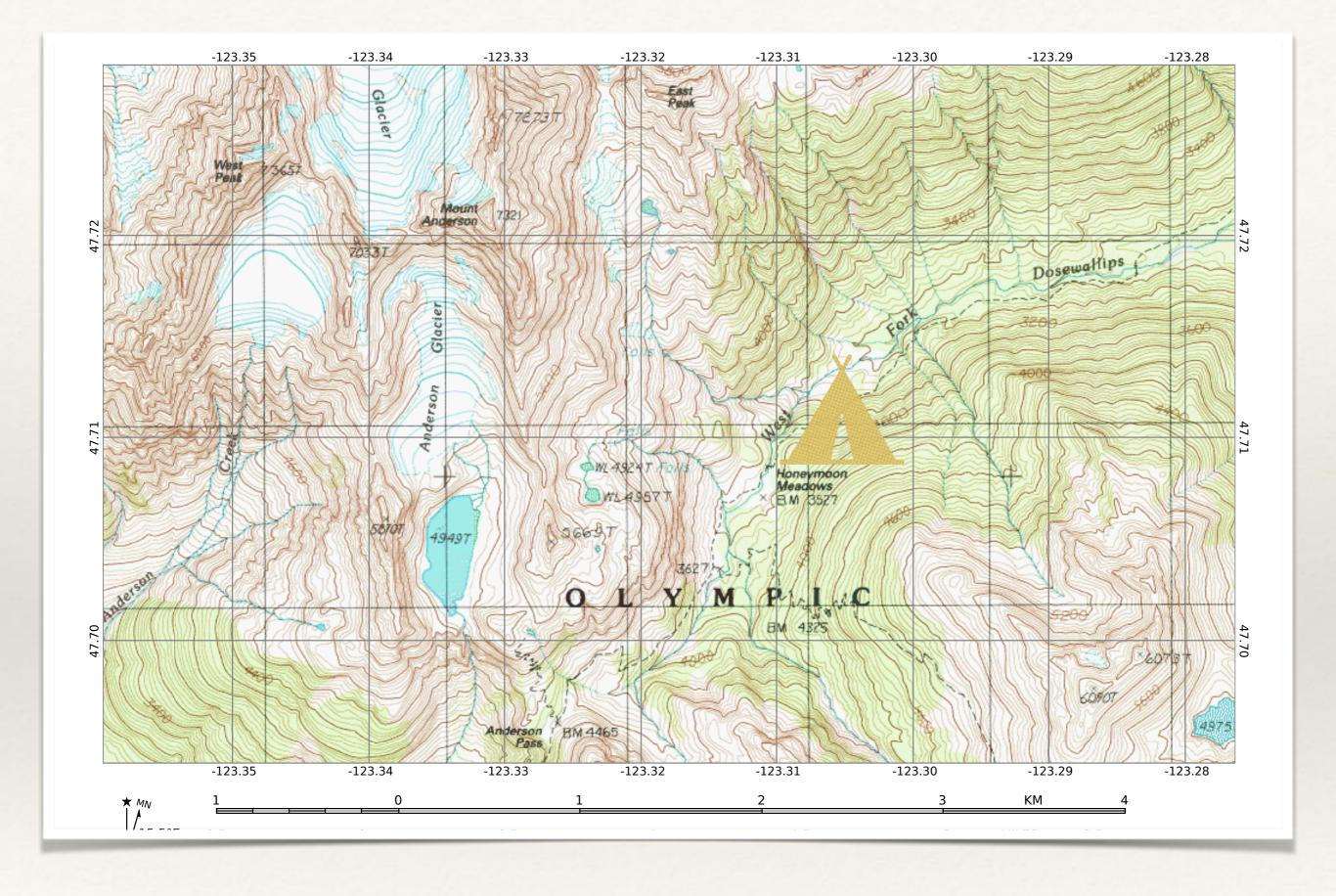














From an Olympics Divide to Above Tree Line

## Summit Day

- Cross the Dosewallips
- To Anderson Pass
- Anderson Glacier
- Fly Paper Pass
- Eel Glacier



Skip your coffee? A cold ford will wake you up!

If flow is too high, back track to the log jam!














Looking back down at Anderson Pass

Dropping into the toe of the Anderson Glacier

















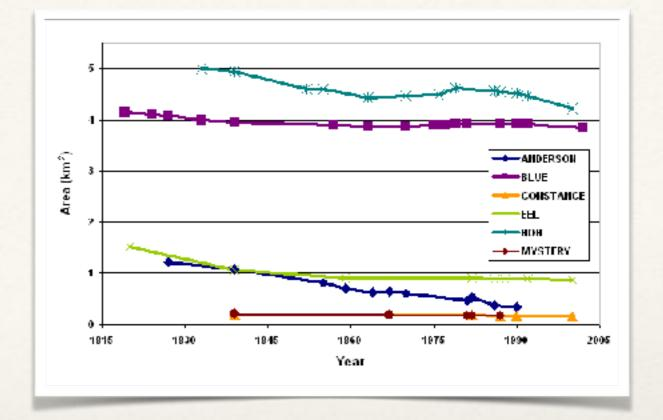
1936 Photo by Asahel Curtis via Washington State Historical Society

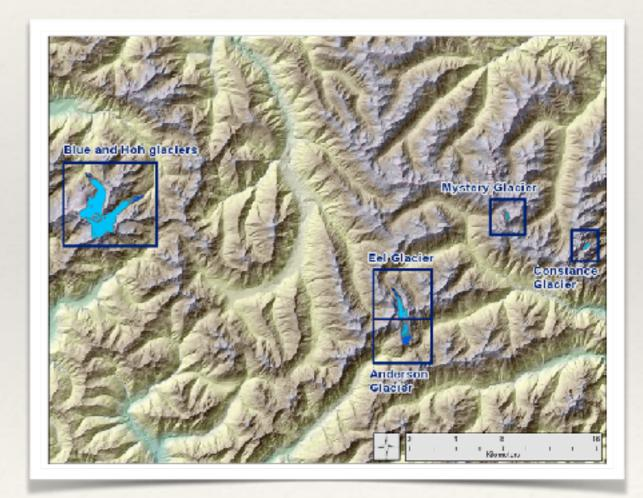
#### Glacier Recession

- Glaciers of the American
   West (<a href="http://glaciers.us">http://glaciers.us</a>)
- Contemporary
   Observations (fellow Mountaineers)















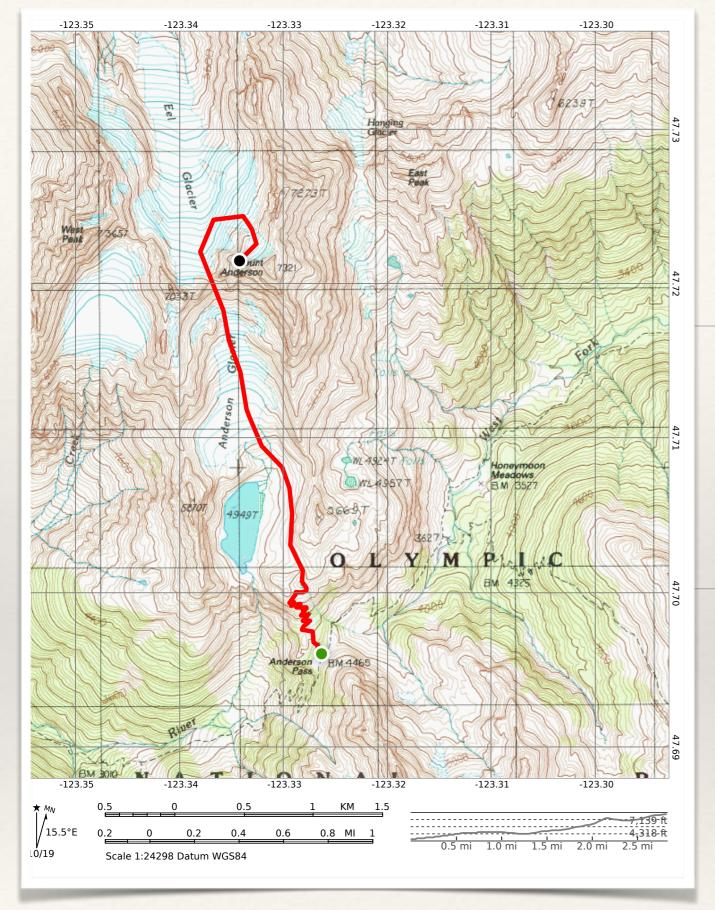




"Only a few fragments of snow remain below Flypaper Pass with what look to be flowing water between them. Unlike the steep snow finger of past years this climb is now a very different beast with a steep and wet chimney at its start. Scrambled to ~5800' without touching snow before deciding to turnaround. I'll be very surprised if Anderson Glacier survives in any form 5 years from now."

-Dave Morgan Trip Report (June 2015)





## Climbing Route

- Cross the Dosewallips
- To Anderson Pass
- Anderson Glacier
- Fly Paper Pass
- Eel Glacier



Flypaper Pass

On the left hand ramp















Traversing on the Eel...

Also a lean glacier.















A cozy summit block

# Now, descend the climbing route...

#### Additional Reading:

- Olympic Mountains A Climbing Guide
- The Land That Slept Late: The Olympic Mountains in Legend & History - Robert L. Wood